Investigating 'Anchor Scour': collaborative partnerships and the applications of seabed mapping

allisonb@uow.edu.au

Allison Broad¹ Matt Rees^{1,2} Tim Ingleton³ Andy Davis¹





- ¹ School of Earth, Atmospheric and Life Sciences, University of Wollongong,
- ² NSW Department of Primary Industries, Marine Ecosystem Unit, Fisheries Research
- ³ Waters, Wetlands and Coasts, NSW Office of Environment and Heritage,



What is 'Anchor Scour'?

Physical disturbance of seabed environments from the anchors and chains used to hold vessels



Vessels routinely anchor & require 'good' holding ground



The Blue Economy

Did You Know?

90% of global trade is carried by sea and will double by 2030

The blue economy promotes smart shipping and transportation to lessen the impacts on the environment.

Increasing pressures on the marine environment

Merchant ship anchor scour:

"Examine ship anchoring activities and potential for physical disturbance to key habitats" (HMBA, 2015)

"Increasing pressure with uncertain impacts and this is not actively managed" (SOE, 2016)









Anchor & chain scour





Figure 2 in - Broad et al (2020) Mar. Poll. Bull. In press

Sound solutions require detailed knowledge



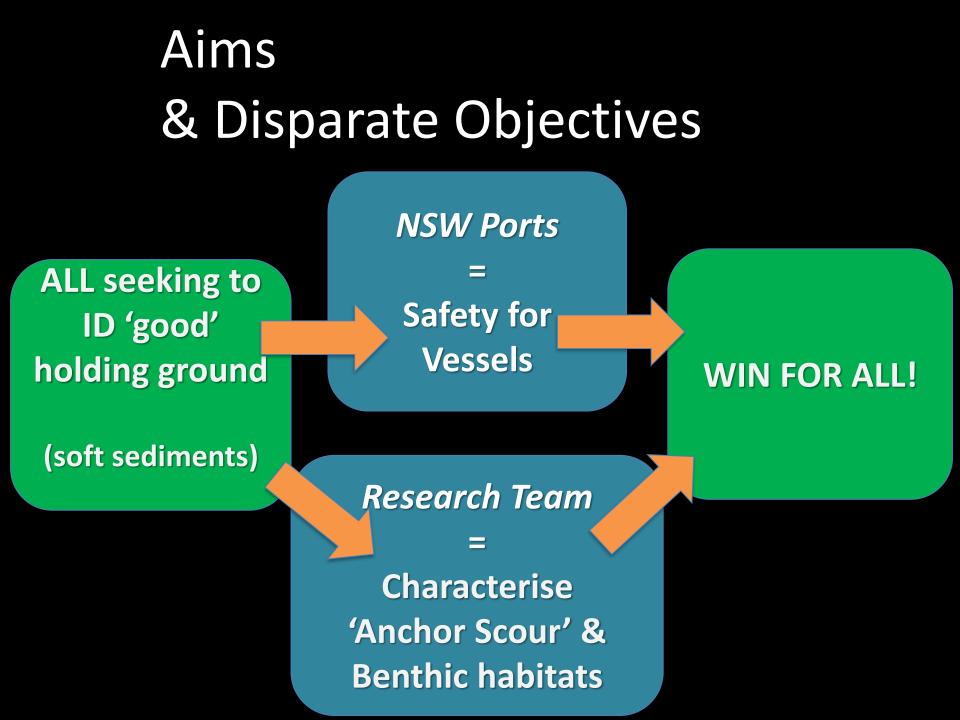









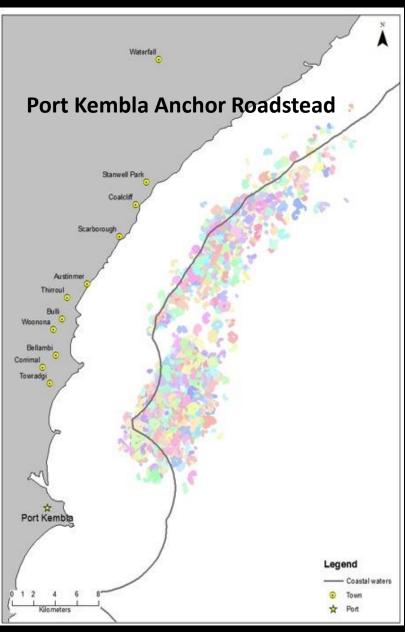
Planning, Industry & Environment



1. Spatial scale of anchoring

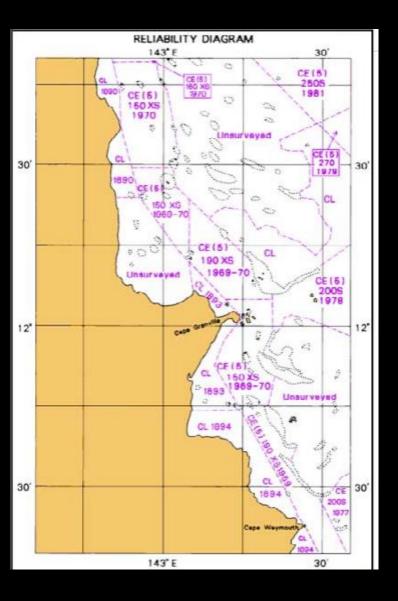
- AIS Data from AMSA (Sept 2012 – June 2015)
- Apply filters (<I kn)






Work by Chantel Steele _UOW PhD Candidate (Supervisors: A Davis & T Ingleton)

2. Habitats affected; historical maps can be patchy





Source: AHO



2. Habitats affected

Mount Ousley



SeaBed NSW

200m

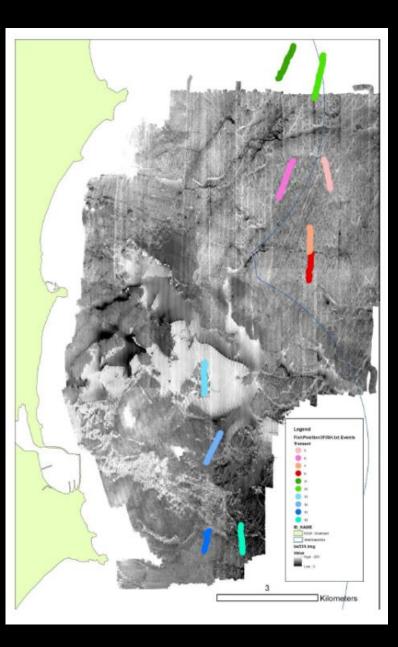
Offshore Wollongong Region High resolution imagery of seabed depth (40-70m)

3. Identification of 'good holding ground'



- ...A work in progress
- Reef ≠ secure holding for vessels
- Limited sufficient area of continuous soft sediments for anchoring
- ~1nm swing circle for each ship within an anchorage


4. Identify areas of high conservation value



Towed Underwater Video (TUV)

Anchored / Anchor-free sites

~16 Lineal Km's of seabed examined



4. Identify areas of high conservation value


3426.6152S15057.24302E4



Sponge collections using Remotely Operated Vehicle (ROV)

- Sponge collections (n=15)
- 6 new species
 ~ 1 in 3 'new' species
- 1 new genus

NSW Temp. East ~ sponge biodiversity hotspot (Van soest et al. 2012)



Take home messages

- Seabed mapping ~ essential to inform ALL managers of the marine estate
- Although stakeholder aims may differ common goals achieved
- Crucial for;
 - Safe & effective expansion of marine infrastructure
 - Identification of high conservation value habitats



Next step in the partnership?

Federal Partners;

- Prioritise seabed-mapping in Federal waters near ports
- Locate good holding ground to designate safe & sustainable anchorages



Logistically difficult & expensive to assess

Thanks to.....







Foundation

RE: THINK

GLOBAL CHALLENGES PROGRAM



NSWPorts



Planning, Industry & Environment

Centre for Sustainable Ecosystem Solutions

References

Broad A, Rees MJ, Davis AR (2020) Anchor and chain scour as disturbance agents in benthic environments: trends in the literature and charting a course to more sustainable boating and shipping. *Mar. Poll. Bull.* **In press**

BMT WBM. (2015) Hawkesbury Shelf Marine Bioregion Threat and Risk Assessment Report. BMT WBM Pty Ltd, Brisbane.

Evans K, Bax NJ, Smith DC (2016). Marine environment: Marine environment. In: Australia state of the environment 2016, Australian Government Department of the Environment and Energy, Canberra.

Van Soest RWM, Boury-Esnault N, Vacelet J, Dohrmann M, Erpenbeck D, De Voogd NJ, et al. (2012) Global Diversity of Sponges (Porifera). PLoS ONE 7(4): e35105.