

AusSeabed Quarterly Showcase

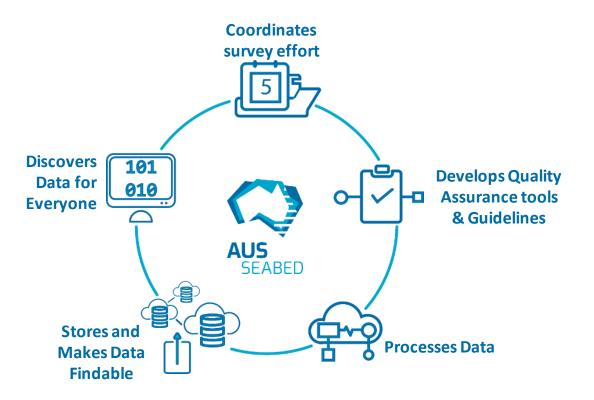
April – June 2023

20 July 2023

Bonaparte, Browse Basins 3D Seismic Derived Bathymetry

Agenda

- 1. Introduction and welcome
- 2. Increment Overview
- 3. Data Acquisition (NSW)
- 4. New Dynamic Coverage Services
- 5. Published Datasets
- 6. WA Data Access Portal
- 7. QAX 2.0
- 8. Geomorphology 2 Part Scheme
- 9. Aus/US MoU Wiki
- 10. AMSA Symposium Update
- 11. AusSeabed Steering Committee Election
- 12. Workplan 23-24
- 13. Next Quarter





Increment Overview

Natalie Lennard, Geoscience Australia

Engagement Coverage Products	Annual workshops	Updated Seabed Coverage (formerly "holdings") Data quality usability framework	Marine Data Register - Tranche 1 QAX 2.0 Data & Infrastructure Modernisation Project (formerly Integrated delivery pipeline)	GMRT - AusSeabed
	July-Sept	Oct-Dec	Jan-March	Apr-June
		2022/23		



Data Acquisition

Tim Ingleton, NSW Department of Planning, Industry and Environment



Neal E, Michal W & Quynh P Geoscience Australia





• What

These Coverages represent an update to the knowledge of bathymetry data and a change from a snapshot version to dynamic layers. As data is received or published the coverages are updated and then each night the Portal is refreshed.

The new Layers can be found in the Portal under the AusSeabed Coordination menu:

😏 Map Layers	~
Search Map Layers	Search
AusSeabed Coordination	N
Areas of Interest 📩	Ð
Bathymetry Acquisitions Coverage (Dynamic) ★	\odot
Bathymetry Compilations Coverage (Dynamic) 📩	\odot
Bathymetry Coverage (Compilations) 2021 📩	\odot
Bathymetry Coverage (Survey-Acquisitions) 2021 ★	€

Title 2021 version	New Title	New Dynamic Layers	
AusSeabed Bathymetry Holdings (by survey)	Bathymetry Coverage (Survey-Acquisitions) 2021	Bathymetry Acquisitions Coverage (Dynamic)	
AusSeabed Bathymetry Holdings (compilations)	Bathymetry Coverage (Compilations) 2021	Bathymetry Compilations Coverage (Dynamic)	



- Why to improve the overall data management practices (process improvements) of the AusSeabed team and to provide a faster turn-around to the marine community increasing data availability knowledge.
- Progress/Status
 - 90% of existing polygons simplified (maintaining area) to improve performance and visualisation
 - Existing attributes cleaned and missing attributes updated
 - Additional attributes added, population of these where it was simple to gather
 - Additional Layers collected from WA DoT, Gold Coast LiDAR, CSIRO and all products published to end of May 2023 included.
 - Published version on the Portal With nightly updates as data becomes available

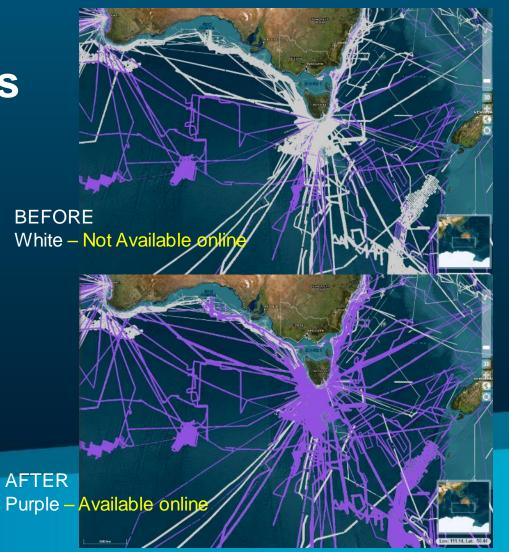


New Features

- Dynamic updates
- Backups/Disaster recovery
- Additional Data
- Additional Attributes
- Additional Filters
- Updated Styles



- New Features
 - Additional Data (>300 new records)
 - WA DoT
 - Gold Coast LiDAR
 - CSIRO and
 - all products by the GA ASB Hub published since the end of 2021
 - Additional data now available online



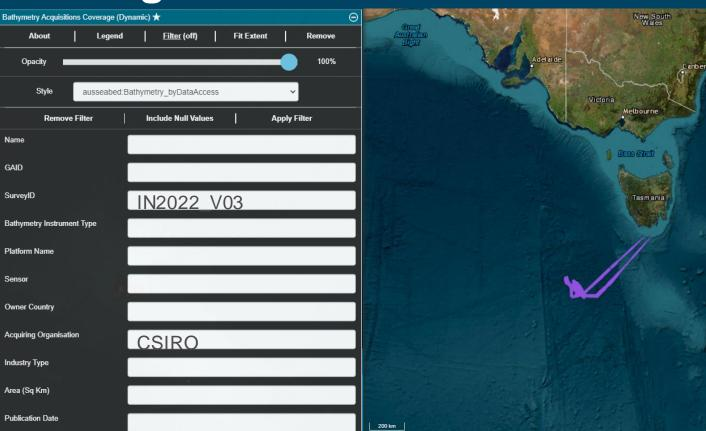


- New Features
 - Additional Attributes

OGC_ID	893
NAME	Tasman and Coral Sea
GAID	4868
NEWGAID	20200017S
SURVEYID	FK201228
PUBLISHED_DATE	2021-04-09
PLATFORM_NAME	RV Falkor
BATHY_TYPE	Multibeam
SENSOR	Kongsberg EM302 and EM710
COLLECTING_ORGANISATIO	JCU/UQ
PRINCIPAL_INVESTIGATOR	Dr Robin Beaman JCU
OWNER_COUNTRY	Australia
START_DATE	2020-12-28
END_DATE	2021-01-25
START_LOCATION	Brisbane
END_LOCATION	Brisbane
AREA_KM2	40285.48
BATHY_URL	http://pid.geoscience.gov.au/dataset/ga/145279
BKSCT_URL	N/A
L3_GRIDDED_ASB	Yes
EMBARGO	N/A
SOURCE	Research

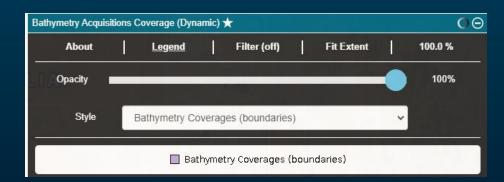


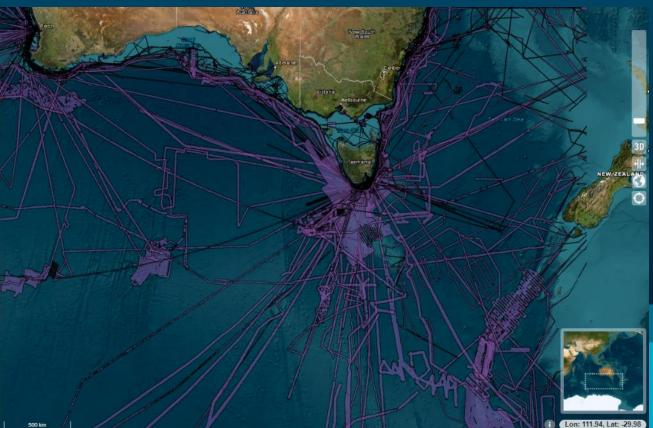
- New Features
 - Additional Filters





- New Features
 - Updated Styles







What's Next

- Populate Additional Attributes
- Determine what else is required to assist in developing What is Mapped statistics

Lessons Learned

- Always plan for complexity
- Can't always plan for resource changes
- Plan a stretch task we changed the delivery from another annual update to dynamic services

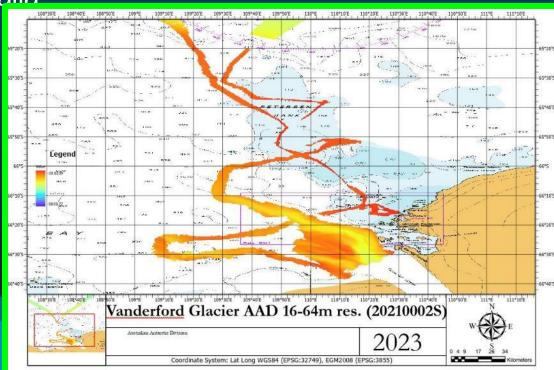






5. Published Datasets

Ops, Noise Suppressors, Geoscience Australia







Huon Marine Park

What's published?



Great Australian Bite Area ~2, 250 km²



Macquarie Ridge Complex Area ~<u>18 887 km</u>²



Research & Management




Fishing



Infrastructure



Enerav



Freycinet Marine Park Area ~4, 433 km²

IN2023_V01
The hyperseture of the second

Cape Darnely, East Antarctica Area ~188 251 km²





Tourism

Defence








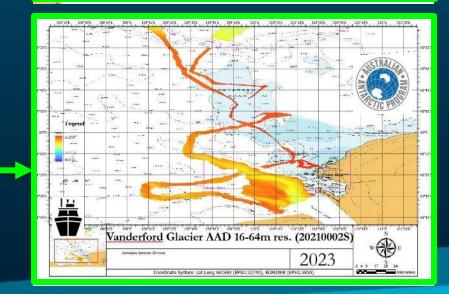






	Label on AusSeabed Marine Data Portal	Institut
	Tasman Sea Bathymetry 16m - 64m (CSIRO) ss200611	CSIRO
	Antarctic Bathymetry 5m - 210m (CSIRO) in2019 v01 - multi-resolution	CSIRO
	Vanderford Glacier Bathymetry	AAD
1	Great Australian Bight 10m - 210m (CSIRO) in2015_c01 - multi-resolution	CSIRO
	Great Australian Bight 10m - 210m (CSIRO) in2015_c02 - multi-resolution	CSIRO
	Southern Ocean 10m - 210m (CSIRO) in2015_e01 - multi-resolution	CSIRO
	Huon Marine Park Bathymetry 5m-210m (CSIRO) in2015_e02 - multi-resolution	CSIRO
	South-Eastern Tasmania 10m - 210m (CSIRO) in2015_e03 - multi-resolution	CSIRO
	South-Eastern Tasmania 10m - 210m (CSIRO) in2015_e04 - multi-resolution	CSIRO
	Freycinet Marine Park Bathymetry 10m - 210m (CSIRO) in2015_e05	CSIRO
	Storm Bay 5m - 210m (CSIRO) in2021_e01 - multi-resolution	CSIRO
	Freycinet Marine Park Bathymetry 5m - 210m (Control of O	CSIRO
	South-East Tasmania 5m - 210m (CSIPe , , , , , , , , , , , , , , , , , , ,	CSIRO
	South-East Tasmania 5m - 210 to a the state of the state	CSIRO
	Southern Ocean 5 27 Dation S	SIRO
	Macquaries and St antibert	WA
	South-Eastern Tasmania 10m - 210m (CSIRO) in2015_e04 - multi-resolution Freycinet Marine Park Bathymetry 10m - 210m (CSIRO) in2015_e05 Storm Bay 5m - 210m (CSIRO) in2021_e01 - multi-resolution Freycinet Marine Park Bathymetry 5m - 210m (CSIRO) South-East Tasmania 5m - 210m (CSIRO) Sout	RO
	Southern Ocean 5pt 37 Data of 5 Macquarie 0 of 37 Data of 5 Southern Total 0 Surveys Hobal 26 New Surveys Southern 1 Revised (New Capability) Southern 1 Revised (New Capability) Southern 1 Revised (New Capability) East Austra Contribution East Austra Multi-resolution East Austra Multi-resolution East Tasma Sydney to Ho Fill to Hobart To a survey of CSIRO) in 2016_e02 - multi-resolution	CSIRO
	sydney to perform (New Scientific)	CSIRO
	Southern 11 ROLLES - Contribution	CSIRO
	East Aust	CSIRO
	East Austra	CSIRO
	East Tasma	CSIRO
	Sydney to Ho	CSIRO
	ay four endource in the interview of the	CSIRO
	Hobart to Sydne emsit Bathymetry 10m - 210m (CSIRO) in2016_t02 - multi-resolution	CSIRO
	Australian Eastern Continental Margin Bathymetry 10m - 210m (CSIRO) in2017_v03 - multi-resolution	CSIRO
	Hobart to Brisbane Transit Bathymetry 10m - 210m (CSIRO) in2018_t01 - multi-resolution	CSIRO
	Brisbane to Hobart Transit Bathymetry 10m - 210m (CSIRO) in2018_t02 - multi-resolution	CSIRO
	East Australian Current Bathymetry 10m - 210m (CSIRO) in2018_v04 - multi-resolution	CSIRO
	East Australian Current IMOS Bathymetry 10m - 210m (CSIRO) in2022_v08 - multi-resolution	CSIRO
	Cape Darnley East Antarctica Bathymetry 10m - 210m (CSIRO) in2023_v01 - multi-resolution	CSIRO
_	Tasman Sea Margin Bathymetry 10m - 210m (CSIRO) in2022_v05 - multi-resolution	CSIRO
	Heard and Macdonald Islands Bathymetry 10m - 210m (CSIRO) in2016_v01 - multi-resolution	CSIRO
	Indian Ocean Territories Seamount Bathymetry 10m - 210m (CSIRO) in2022_v08 - multi-resolution	CSIRO
	Southern Ocean Time Series Bathymetry 10m - 210m (CSIRO) in2019_v02 - multi-resolution	CSIRO
	Indian Ocean Bathymetry 10m - 210m (CSIRO) in2019_v03 - multi-resolution	CSIRO





Total: ~1, 440, 561 km² (~18% area of Australia)







What's next?

Releasing Entity

Queued

Label on AusSeabed Marine Data Portal

Vessel

AHO	Western approaches to Torres Strait, QLD 2020 30m	MV Pacific Conquest; VH-VEH Cessna 441;USV
AHO	Gulf St Vincent (North), SA 2020 30m	MV Pacific Conquest, USV
AHO	Backstairs Passage, SA 2021 30m	MV Ocean Dynasty
AHO	Camden Sound (North-West) WA 2022 30m	MV Ocean Dynasty; MV Empress
AHO	Banks Strait to Cape Barren, TAS 2022 30m	MV Offshore Solution; SMB Indigo
AHO	Cape Barren to Babel Island, TAS 2021 30m	MV Ocean Dynasty; MV Pacific Crest
AHO	Flinders Island NE, TAS 2021 30m	MV Offshore Surveyor
UWA	Otway, Gippsland Basins and Bass Strait Bathymetry 2022 30m	Various
Ocean Infinity	Norfolk Island Nearshore and Coastal Habitat Mapping AU420 Bathymetry 2021 1m	M/V Offshore Solution
AHO	Approaches to Darwin, Beagle Gulf (HIPP SI 1002) Bathymetry 2020 30m	SV Limitless and PHS Zephyr
AHO	Mavis Reef (East), Bonaparte Archipelago (HIPP SI 1011) Bathymetry 2020 30m	MV Warrego
CSIRO	SE Tasmania (CSIRO) (SS01/2008)	Southern Surveyor
GA	Austrea 1 Bathymetry 1999 100m	L'Atalante
CSIRO	Tasmanian Seamounts 2 (CSIRO) (SS02/2007)	Southern Surveyor







Strengthened ties between CSIRO and GA through collaborative innovation

- Developing multi-resolution capability provided opportunity to learn from each other
- Better understanding each others processes has enhanced coordination
- Efficient upgrade to new dynamic update system (minimal disruption to services)



https://portal.ga.gov.au/persona/marine



WA Data Access Portal

Ralph Talbot-Smith,

Western Australia Department of Transport



QAX 2.0 Lachlan Hurst, FrontierSI



Identify and address issues preventing the adoption of QAX for bathymetry quality assurance checks.

Establish working group to support development of roadmap, prioritisation, and provide domain expertise.

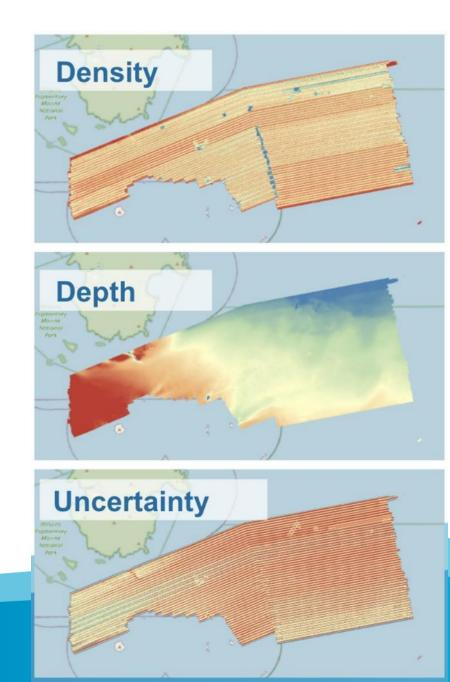
Engage broader bathymetry community.

Gridded Input Files

Issue 1: QAX **required input files to be translated** into 3 band GeoTIFFs, with bands in a specific order

Issue 2: QAX required all three bands to run any check

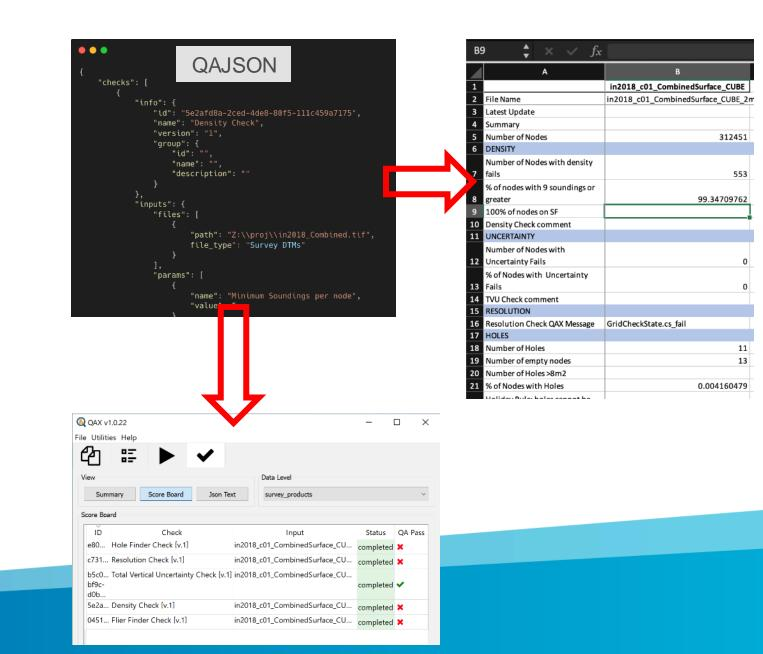
QAX now supports single and 3 band GeoTIFFs. Specific ordering is not required, but naming conventions must be adhered to. Checks no longer require all 3 bands.



Report Outputs

Issue: No easy way to export QAX result summary information

QAJSON generated by QAX can now be saved to an Excel worksheet.

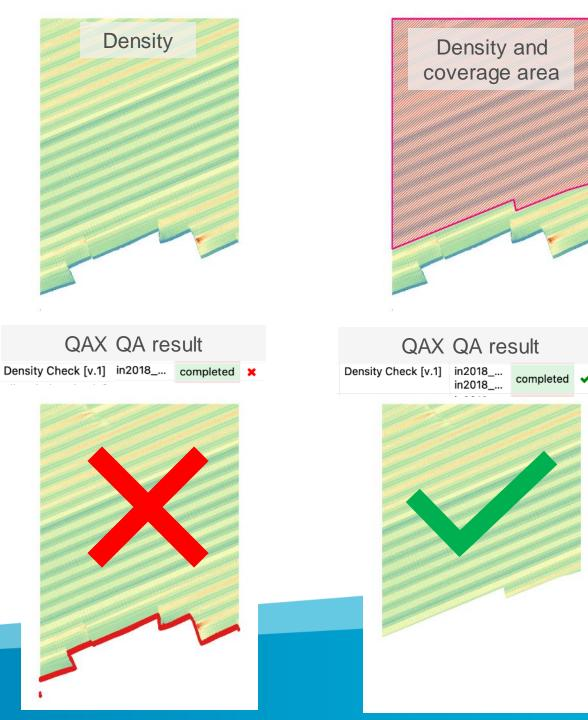


Coverage Area

Issue: QAX would often fail datasets due to low density and/or holes around edges of dataset

A coverage area can now be specified within QAX. QA checks are only run on the data within this coverage area.

Bonus: use a coverage area to run QA over small problematic areas of large datasets



Density and

Common Standard Defaults

Issue: user must provide a series of parameters to each check that are generally taken from common standards.

Users can now select from a list of common standards, selecting a standard will populate the default check input parameter values.

QAX v1.0.22

ረብ

Profile:

HTPP

Program

Check Tools:

Survey Products

Coverage Area:

File Utilities Held

<u>ات</u>

Profile and Specification Settings

HydroScheme Industry Partnership

MBES Grid Checks Finder Gr

_

Standard:

IHO - 2 IHO - Exclusive

HIPP - 1

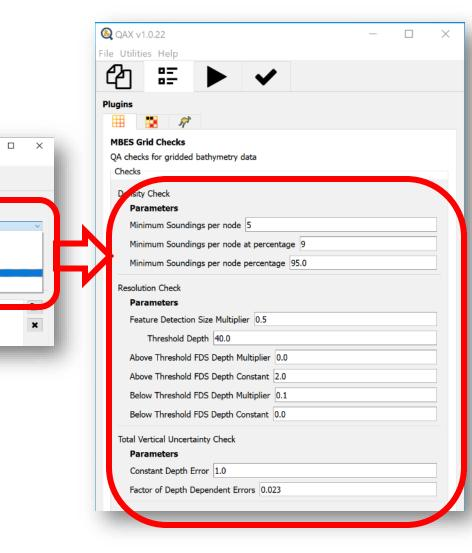
IHO - 1a

IHO - 1b

IHO - 2

IHO - Special

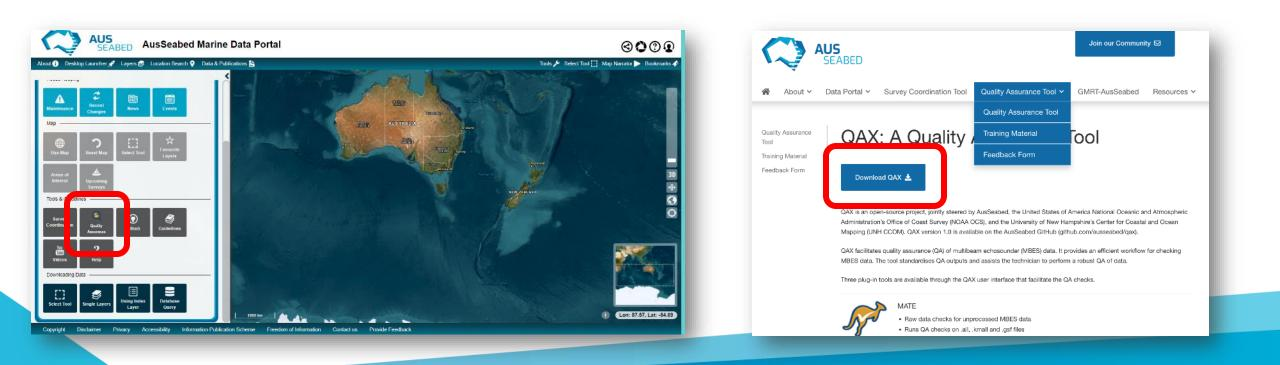
HIPP - Passage





Available now

https://github.com/ausseabed/qax/releases



Working Group

Charles Collins - EGS Survey

Ian Phillips - Australian Hydrographic Office

Justy Siwabessy - Geoscience Australia

Paul Kennedy - Guardian Geomatics

What's Next

Expanded working group

Developing list of potential QAX 3.0 features

Diversification of QAX development team

Develop support plan

Contact

ausseabed@ga.gov.au



Geomorphology 2-Part Scheme

Rachel Nanson,

Geoscience Australia



Aus/US - Ocean Mapping Wiki

Emma Hickerson, Geoscience Australia

Home

kjerram edited this page 2 weeks ago · 93 revisions

		Find a page
C) Wiki	The Ocean Mapping Community Wiki is hosted by the Multibeam Advisory Committee (MAC). This is a collaborative space to share resources and expertise from the global ocean mapping community, with the aim of improving data quality for all.	 Home Announcements
7	The value of this wiki depends on community involvement. Your helpful resources, best practices, and 'lessons learned' are welcome! Get involved by becoming a contributor or joining the public discussions and troubleshooting forums.	Contributing Recently updated Multibeam topics
L	Announcements	Other mapping topics Mapping basics
form for sources	Check out the Community Announcements and Awareness section for non-commercial news from around the ocean mapping community.	ADCP resources Midwater mapping Subbottom profiling
that can be ons	Contributing	Positioning Helpful links Resources
ce nce	We hope you'll add your expertise to the conversation and provide feedback. See the Contribution Guidelines to see who is contributing and how we are moderating the site content.	Open-source data tools Best practices Helpful presentations and
	Recently updated	papers Why map the ocean? Multibeam Advisory Committee
	1. Share your EK80 troubleshooting and requests with the EK80 Ocean Best Practices Working Group	Contact us
	 Help out your navigators with the ECDIS Converter for survey line plans Share non-commercial news under the Community Announcements and Awareness section 	Assessment Tools
anmanni	ng/community/Wiki - GitHub	

- Ocean Mapping Community (OMC) Wiki released in 2022
- Hosted by the <u>Multibeam Advisory</u> <u>Committee</u>.
- Centralized, living, and public platform for highlighting new and up-to-date resources
- Examples of common approaches that can be adapted for various mapping missions
- Not intended to replace best practice repositories or manufacturer guidance

Home · oceanmapping/community Wiki · GitHub

Data Acquisition

ejheffron edited this page on Jun 10 \cdot 16 revisions

Resources for planning and conducting a multibeam survey.	• Pages 17
Add / modify topics as needed. This page is not going to be a one-size-fits-all SOP, as platforms, systems, and survey requirements vary wildly. These resources may be split into different pages as they grow.	Find a page
See Transit Mapping for optimizing mapping opportunities on transits.	▶ Home
	Assessment Tools
Planning	Backscatter Normalization
Where do you want to survey?	Backscatter Processing
Finding existing data	Calibration (Patch Test)
Links to data repositories and planning resources	Contributing
1. GMRT resources - only processed data is published to this grid; GMRT includes much more than bathymetry	 Data Acquisition Planning
2. GMRT Map Tool - select subsets of GMRT data for download in a variety of formats	Finding existing data
3. GEBCO - download grids with or without satellite altimetry mask	Planning surveys
4. Seabed2030 - a global effort to map the seafloor in high resolution	Creating line plans
5. IHO Data Centre for Digital Bathymetry - find out where industry and other non-public data exists	Finding ancillary information
6. NCEI Bathymetry Viewer - most of the data in this mosaic is not processed - user beware	Coverage
7. EMODnet Bathymetry - European data portal, including access requests for non-public data	Acquisition
8. AusSeabed Data Portal - Australian marine data resources, including national compilations and regional surveys	Sound speed
9. SCUFN - find a seafloor feature name, or submit a name for a new seafloor feature!	Runtime parameters
	Filters
Planning surveys	Watchstanding
5 ,	Processing
1. NOAA Tides & Currents -	Metadata
2. SmartMap - sound speed forecasting and line planning web service	Examples
3. UNH Map Portal - web map apps for CCOM-related data products; also available to integrate with ESRI Arc Pro/Online	Dimensional Control
4. AusSeabed Survey Coordination - identify areas of interest and coordinate survey plans within Australian waters	Hardware Health

Data Acquisition

ejheffron edited this page on Jun 10 \cdot 16 revisions

Resources for planning and conducting a multibeam survey.

Add / modify topics as needed. This page is not going to be a one-size-fits-all SOP, as platforms, systems, and survey requirements vary wildly. These resources may be split into different pages as they grow.

See Transit Mapping for optimizing mapping opportunities on transits.

Planning

Where do you want to survey?

Finding existing data

Links to data repositories and planning resources

- 1. GMRT resources only processed data is published to this grid; GMRT includes much more than bathymetry
- 2. GMRT Map Tool select subsets of GMRT data for download in a variety of formats
- 3. GEBCO download grids with or without satellite altimetry mask
- 4. Seabed2030 a global effort to map the seafloor in high resolution
- 5. IHO Data Centre for Digital Bathymetry find out where industry and other non-public data exists
- 6. NCEI Bathymetry Viewer most of the data in this mosaic is not processed user beware
- 7. EMODnet Bathymetry European data portal, including access requests for non-public data
- 8. AusSeabed Data Portal Australian marine data resources, including national compilations and regional surveys
- 9. SCUFN find a seafloor feature name, or submit a name for a new seafloor feature!

Planning surveys

- 1. NOAA Tides & Currents -
- 2. SmartMap sound speed forecasting and line planning web service
- 3. UNH Map Portal web map apps for CCOM-related data products; also available to integrate with ESRI Arc Pro/Online
- 4. AusSeabed Survey Coordination identify areas of interest and coordinate survey plans within Australian waters

•	Pages 17
Fi	nd a page
Þ	Home
Þ	Assessment Tools
Þ	Backscatter Normalization
Þ	Backscatter Processing
Þ	Calibration (Patch Test)
Þ	Contributing
Ŧ	Data Acquisition
	Planning
	Finding existing data
	Finding existing data
	Finding existing data Planning surveys
	Finding existing data Planning surveys Creating line plans
	Finding existing data Planning surveys Creating line plans Finding ancillary information
	Finding existing data Planning surveys Creating line plans Finding ancillary information Coverage
	Finding existing data Planning surveys Creating line plans Finding ancillary information Coverage Acquisition
	Finding existing data Planning surveys Creating line plans Finding ancillary information Coverage Acquisition Sound speed
	Finding existing data Planning surveys Creating line plans Finding ancillary information Coverage Acquisition Sound speed Runtime parameters
	Finding existing data Planning surveys Creating line plans Finding ancillary information Coverage Acquisition Sound speed Runtime parameters Filters
	Finding existing data Planning surveys Creating line plans Finding ancillary information Coverage Acquisition Sound speed Runtime parameters Filters Watchstanding
	Finding existing data Planning surveys Creating line plans Finding ancillary information Coverage Acquisition Sound speed Runtime parameters Filters Watchstanding Processing
•	Finding existing data Planning surveys Creating line plans Finding ancillary information Coverage Acquisition Sound speed Runtime parameters Filters Watchstanding Processing Metadata

<> Code 💿 Issues 7 📫 Pull requests 🖓 Discussions 🖽 Projects 🖽 Wiki 🕕 Security 🗠 Insights

- QPS Qimera commonly used by the UNOLS fleet and ocean exploration programs; full capability for expert users with simple processing paths for non-experts (e.g., new watchstanders, interns)
- Saber not as commonly used outside Leidos
- SonarScope Matlab-based multibeam processing package from IFREMER

QA/QC software

Software for checking multibeam data quality and completeness from acquisition and through final surfaces.

• QAX - a joint project between AusSeabed, NOAA, and CCOM (see project on GitHub)

Seafloor characterization

Software for characterizing and/or classifying seafloor by morphology, backscatter, and other parameters. These options expand upon built-in tools available in some multibeam data processing packages listed above.

 Seabed Geomorphology Tools - Python tools for classifying seabed based on shape, backscatter, sub-bottom/seismic, and other data

Data archive

Data submission to an archive or repository depends on the pre-mission agreement between the various organizations involved. It is strongly recommended to have a pre-determined data management plan so that these details are well known before the vessel/vehicle return to port.

In general, raw data should be submitted to NCEI. Processed grids to be incorporated into the GEBCO grid can be submitted through the GEBCO site.

contributing
Data Acquisition
Dimensional Control
Hardware Health
 Multibeam Data Processing
Processing software
QA/QC software
Seafloor characterization
Data archive
NCEI
Packaging the data
Sea Acceptance Testing
Software Updates
Sound Speed
Top 10 multibeam issues
Transit Mapping
Show 2 more pages

Clone this wiki locally

https://github.com/oceanmapping/co

A Notifications

<> Code 💿 Issues 7 📫 Pull requests 😡 Discussions 🗄 Projects 🖽 Wiki 🕕 Security 🗠 Insights

- QPS Qimera commonly used by the UNOLS fleet and ocean exploration programs; full capability for expert users with simple processing paths for non-experts (e.g., new watchstanders, interns)
- Saber not as commonly used outside Leidos
- SonarScope Matlab-based multibeam processing package from IFREMER

QA/QC software

Software for checking multibeam data quality and completeness from acquisition and through final surfaces.

• QAX - a joint project between AusSeabed, NOAA, and CCOM (see project on GitHub)

Seafloor characterization

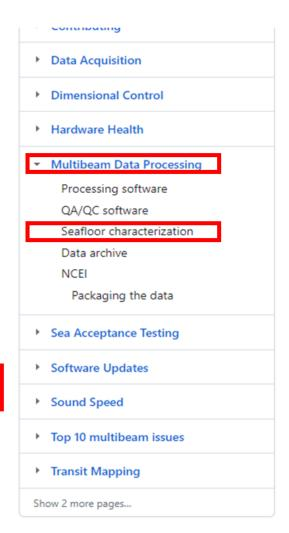
Software for characterizing and/or classifying seafloor by morphology, backscatter, and other parameters. These options expand upon built-in tools available in some multibeam data processing packages listed above.

Seabed Geomorphology Tools - Python tools for classifying seabed based on shape, backscatter, sub-bottom/seismic, and other data

Data archive

Data submission to an archive or repository depends on the pre-mission agreement between the various organizations involved. It is strongly recommended to have a pre-determined data management plan so that these details are well known before the vessel/vehicle return to port.

In general, raw data should be submitted to NCEI. Processed grids to be incorporated into the GEBCO grid can be submitted through the GEBCO site.



Clone this wiki locally

https://github.com/oceanmapping/co

A Notifications

Goceanmapping / community Public

<> Code 💿 Issues 👔 🏥 Pull requests 🖓 Discussions 🗄 Projects 🖽 Wiki 🛈 Security 🗠 Insights

Best practices

- 1. Ocean Best Practices a repository for ocean science SOPs from around the world
- 2. IHO-IO GEBCO Cookbook a technical reference manual focused on how to build grids
- 3. NOAA OER Deepwater Exploration Mapping a reference for NOAA OER mapping operations on the NOAA Ship Okeanos Explorer

4. Australian Multibeam Guidelines - a technical reference manual focused on multibeam operations

Helpful presentations and papers

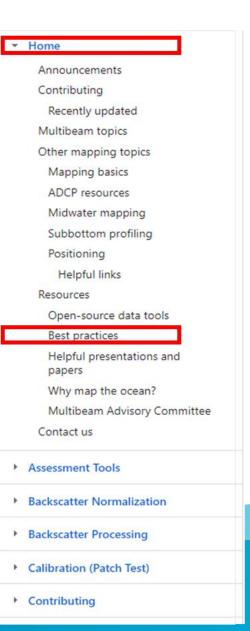
- 1. Sonar Synchronization and Tradeoffs
- 2. Rolling Deck to Repository Overview 2020 RVTEC
- 3. Open Vessel Data Management 2020 RVTEC
- 4. Lessons Learned from a Successful Integration of the EM 304 MKII Variant Multibeam Sonar
- 5. Ocean Exploration in a Data-Rich World white paper from 2022 National Ocean Exploration Forum
- 6. Exploring the use of Sound Speed Profiles... 2022 Ocean Sciences
- 7. Calibration of Acoustic Instruments Summarizes fundamental sonar theory and details calibration methods.
- 8. Multibeam Sonar Theory of Operation a clear overview of sonar concepts (multibeam and sidescan)

Why map the ocean?

Most of this wiki focuses on how to map the watery 71% of our planet. Here are a few examples of why.

Beyond the critical role of safety of navigation, ocean mapping is important for a wide array of reasons:

- 1. confirming plate tectonics and ancient oceans
- 2. understanding ocean circulation and climate
- 3. studying historic tsunamis and present risks
- 4. managing fisheries and food sources
- 5. tracking sources of greenhouse gases
- 6. routing global submarine cables
- 7. catching up to maps of our moon and Mars



Ocean Mapping Community Wiki

https://github.com/oceanmapping/community/wiki



AMSA Symposium

Tim Ingleton, NSW Department of Planning, Industry and Environment

Steering Committee Elections

AUS SEABED

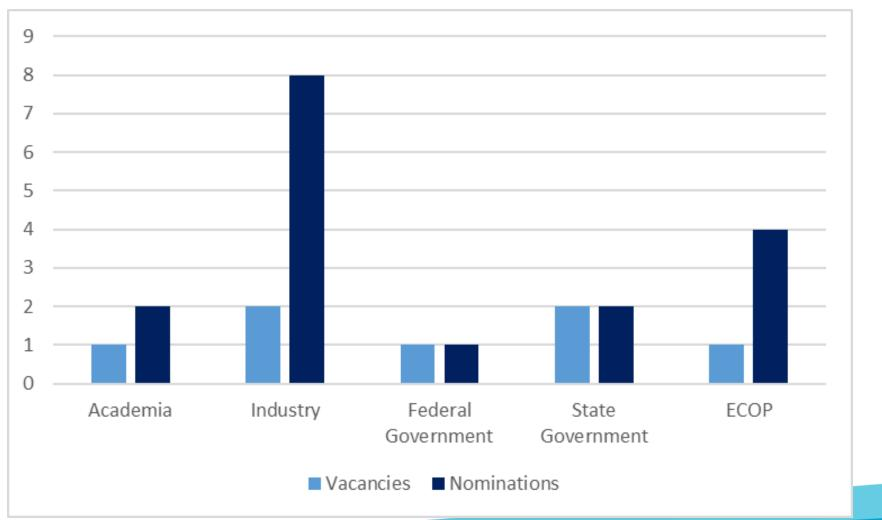
Aero Leplastrier

2023 Steering Committee memberships up for renewal

A number of organisations reached the end of their terms on the committee this year.



Nomination details



2023 Steering Committee Renewal – Returning Organisations



2023 Steering Committee Renewal – Incoming members

The following organisations and representatives are joining the SC for the first time



Steering Committee membership history

	2018	2019	2020	20	21	2022		2023	2024
Kim Picard, Geoscience Australia							Standing		
Scott Nichol, Geoscience Australia						Standing	THE THE	Net	
Natalie Lennard, Geoscience Australia						menner		:	itanding member
Wendy Stewart, Australian Hydrographic Office		Standing member							
Nigel Townsend, Australian Hydrographic Office			Standing mer	nber - Deputy Chair		Standing m	ember - Chair		
Richard Cullen, Australian Hydrographic Office									tanding member
Tara Martin, CSIRO		Standing	g member						
Stuart Edwards, CSIRO Marine National Facility						Standing	g member		
Johnathon Kool, Australian Antarctic Division		Federal representative							
Cath Samson, Parks Australia				Feo	deral representati	ive			
David Logan, Parks Australia							Federal	ivo	
Merinda Nash, Department of Climate Change, Energy, the Environment and Water							(Pripseila)	Fee	leral representative
Daniel Lerodiaconou, Deakin University (Acting for VIC Government)	State rep	presentative							
Ralph Talbot-Smith, WA Department of Transport				State repre	esentative				
Tim Ingelton, NSW Department of Planning, Industry and Environment			State r	epresentative					
Gretchen Grammer, SA Research and Development Institute			State r	epresentative					
Mark Doubell, SA Research and Development Institute						State rep	resentative		
Tom Doyle, NSW Department of Planning, Industry and Environment								St	ate representative
James Daniell, James Cook University		Academic representative							
Vanessa Lucieer, University of Tasmania		Academic representative							
Mary Young, Deakin University					Academic re	epresentative			
lain Parnum, Curtin University						Academic representative			
Hugh Parker, Fugro		Industry re	presentative						
Nathan Quadros, FrontierSI		Industry representative - Deputy Ch	air						
Paul Kennedy, Guardian Geometrics		Industry representative							
Clive Fraser, FrontierSI			Industry	representative					
David Crossman, IIC Technologies Australasia			Industry	representative	. ir	ndustry representative - Deputy Ch	air		
Martin Tunwell, iXblue Pty Ltd, Ocean Infinity Aus						In	dustry repres	entative	
Richard Cullen, Hydrographic and Cadastral Survey						Industry representative			
Geoffrey Lawes, iXblue Pty Ltd					Industry represe	ntative			
Henry Johnson, Kongsberg Discovery								Ind	ustry representative
Emily Twiggs, EOMAP								Ind	ustry representative
Kevin Mackay, National Institute of Water and Atmospheric Research	International representative								
Mardi McNeil, QLD University of Technology						Early Career Ocean Prof	fessional		
Alysha Johnson, University of Wollongong								Early Ca	reer Ocean Professio



AusSeabed Workplan Overview 23/24

Kim Picard, Geoscience Australia



Steps towards achieving our 2025 roadmap ... 2030

Preparation for scaling







National Seabed Mapping Plan



Governance and Operations

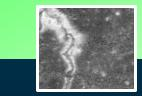
Data Modernisation



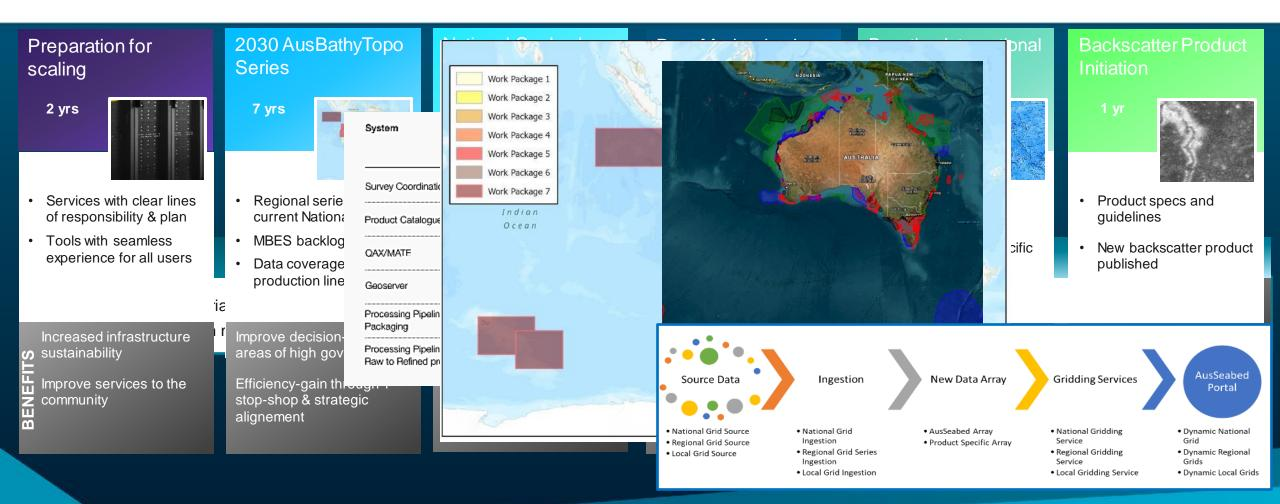
Boosting International Engagement



Backscatter Product

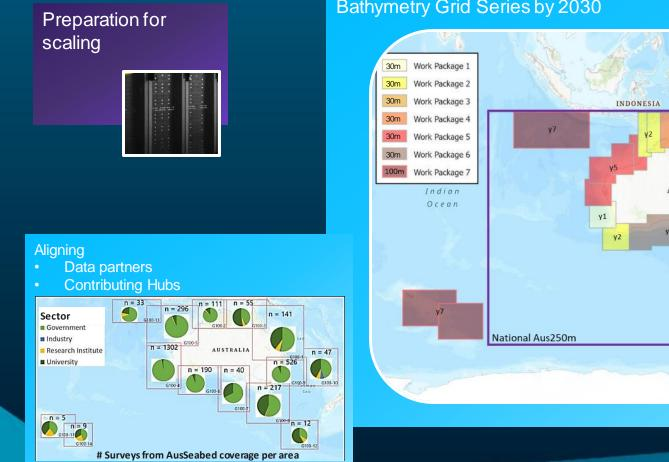


AUS SEABED Steps towards achieving our 2025 roadmap ... 2030

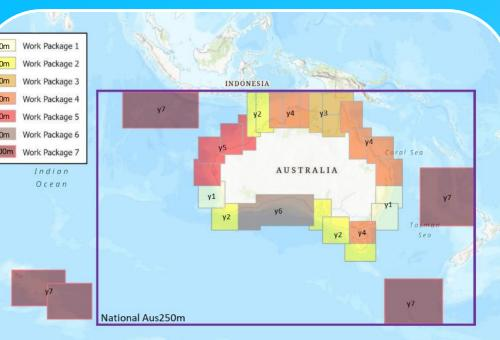




Aligning and optimising our efforts



Bathymetry Grid Series by 2030



Data Custodianship Modernisation



National Seabed Mapping Plan





Program Increment – The Next Quarter

Natalie Lennard, Geoscience Australia

Last year's workplan.....

als	Products			Marine Data Register - Tranche 1	GMRT - AusSeabed		
2025 Program Goals	Coverage		Updated Seabed Coverage (formerly "holdings") Data quality usability framework	QAX 2.0 Data & Infrastructure Modernisation Project (formerly Integrated delivery pipeline)			
202	Engagement	Annual workshops			Aus/US partnership		
		July-Sept	Oct-Dec	Jan-March	Apr-June		
		2022/23					

Last year's workplan.....

als	Products			Marine Data Register - Tranche 1	GMRT - AusSeabed		
5 Program Go	Coverage		Updated Seabed Coverage (formerly "holdings") Data quality usability framework	QAX 2.0 Data & Infrastructure Modernisation Project (formerly Integrated delivery pipeline)			
2025	Engagement	Annual workshops			Aus/US partnership		
		July-Sept	Oct-Dec	Jan-March	Apr-June		
		2022/23					

The next quarter

For later.....

Governance	 Annual Reporting Work planning Steering Committee - 27/7/23 Executive Board - 14/8/23 Recruitment 	Backscatter Product Initiation
Preparation for Scaling	 Geoserver Replacement Marine Data Register – security and data migration 	International Engagement
2030 AusBathyTopo Series	 Communications Recruitment Prioritisation of Data GA/AHO Licences definition Processing insourcing 	
National Seabed Mapping Plan	 June Workshop Report Quality Framework QAX Scoping Reporting Framework for Sufficiently Mapped Seafloor 	
Data Modernisation	 Project Initiation Data Analysis and design commencement 	



Special thanks to our departing Program Director Kim Picard





Thankyou

Contact us Ausseabed@ga.gov.au www.ausseabed.gov.au